MINUTES OF A MEETING OF THE BOARD OF DIRECTORS OF TARRANT REGIONAL WATER DISTRICT HELD ON THE 18TH DAY OF DECEMBER 2007 AT 9:30 A.M.

The call of the roll disclosed the presence of the Directors as follows:

Present
Victor W. Henderson
Hal S. Sparks III
Jack R. Stevens
Marty V. Leonard
Jim W. Lane

Also present were James M. Oliver, Alan Thomas, Ken Brummett, Linda Christie, Wesley Cleveland, Nancy King, David Marshall, Wayne Owen, Kari Schultz, and Sandy Swinnea.

Also in attendance were George Christie, General Counsel for Tarrant Regional Water District (the Water District); Dick Fish of Save Eagle Mountain Lake; Adelaide Leavens of Streams and Valleys; Alyssa Martin and Jody Allred of Weaver and Tidwell, LLP; Dan Buhman of KBR; Rusty Gibson, Wendy Shabay and Gabe Johnson of Freese and Nichols, Inc.; Max Baker of the Fort Worth Star Telegram; Jay Pritchard of Trinity River Communications and Earl Alexander.

President Henderson convened the meeting with the assurance from management that all requirements of the "open meetings" laws had been met.

1.

All present were given the opportunity to join in reciting the Pledge of Allegiance.

2.

On a motion made by Director Leonard and seconded by Director Lane, the Directors unanimously voted to approve the minutes from the meeting held November 20, 2007. It was accordingly ordered that these minutes be placed in the permanent files of Tarrant Regional Water District.

3.

Dick Fish of Save Eagle Mountain Lake announced that the Annual Boat Parade of Lights was held Sunday night, December 16, 2007.

Adelaide Leavens of Streams and Valleys made a presentation on the Riverside Trailhead.

5.

With the recommendation of management and the Finance Committee, Director Sparks moved to provide for the ad valorem taxation of "goods-in-transit" which would otherwise be exempt under Section 11.253(b) of the Texas Tax Code and not exempt under other law. Director Leonard seconded the motion and the vote in favor was unanimous.

6.

With the recommendation of management and the Finance Committee, Director Sparks moved to approve the internal audit plans for fiscal years 2008, 2009 and 2010. Funding for the 2008 plan is included in the FY 2008 General Fund Budget. Director Stevens seconded the motion and the vote in favor was unanimous.

7.

Director Leonard moved to approve the appointment of Linda Christie to Tax Increment Zone #13. Additionally, Linda Christie is authorized to negotiate satisfactory agreements for both TIF #12 and TIF #13 for the Board President's signature. Director Lane seconded the motion and the vote in favor was unanimous.

8.

With the recommendation of management and the Construction Committee, Director Leonard moved to approve the purchase of materials and labor for the initial construction of the entrance and pavilions at Eagle Mountain Park. This includes: 1) purchase of structural galvanized steel fabrication for the low bid of \$136,585 submitted by NASCO, Inc; 2) purchase of materials and labor necessary in the construction of the entry gate and adjacent rock wall for the low bid of \$47, 125 submitted by TRC Construction; and 3) purchase of up to 450 cubic yards of concrete for all building slabs, adjacent sidewalk and the bus landing drop off for the low bid of \$72 per cubic yard (not to exceed a total of

\$32,400) submitted by Wide Ready Mix. Funding for these purchases is included in the FY 2008 General Fund Budget. Director Stevens seconded the motion and the vote in favor for all was unanimous.

9.

With the recommendation of management and the Operations Committee, Director Lane moved to approve capital expenditures as noted below:

Equipment	Vendor	Funding Source	Approved Amount
ITB #08-015	LuBer Brothers	General Fund	\$67,844.75
15' Commercial Mower	Dallas, TX		

Director Sparks seconded the motion and the vote in favor was unanimous.

10.

With the recommendation of management and the Construction Committee, Director Stevens moved to approve Change Order #01 to the Arlington Outlet Expansion Contract with Archer Western Contractors, Ltd. for the removal and replacement of the damaged section of the existing concrete discharge chute at Village Creek in the amount of \$72,635. Funding for this contract is included in the 2006 Bond Issue. Director Sparks seconded the motion and the vote in favor was unanimous.

11.

With the recommendation of management and the Construction Committee, Director Lane moved to approve Change Order #02 to the Eagle Mountain Connection Pipeline Contract B with Garney Construction for the construction of a stable trench bottom just north of Silver Creek Crossing for an amount not to exceed \$1,923,053.38. Funding for this contract is included in the 2006 Bond Issue. Director Leonard seconded the motion and the vote in favor was unanimous.

12.

With the recommendation of management and the Construction Committee, Director Leonard moved to approve Change Order #06 to the Eagle Mountain Connection Pump Stations Contract C for door security at the Rolling Hills and Benbrook Booster pump stations in the amount of \$27,539.87 and security system changes in the amount of \$70,652.79 for a total change amount of \$98,192.66. Funding

for this contract is included in the 2006 Bond Issue. Director Stevens seconded the motion and the vote in favor was unanimous.

13.

Staff reports were next presented which included:

-Renewable Energy

14.

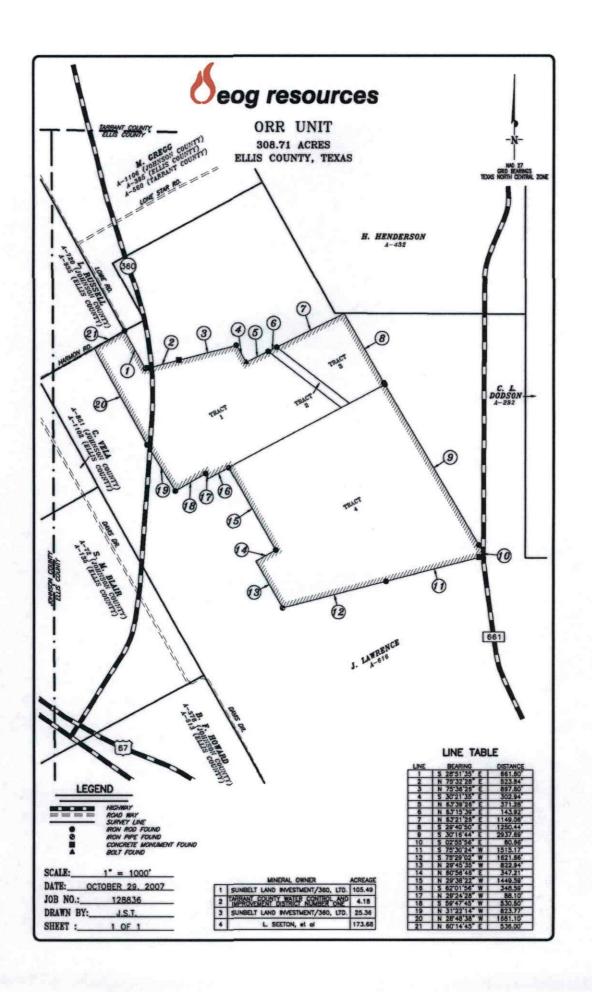
The President and presiding officer next called an executive session at 10:43 a.m. under V.T.C.A., Government Code, Chapter 551.071 to consider pending or contemplated litigation - Oklahoma water resources; and under Chapter 551.072 to consider real property issues – Eagle Mountain Emergency Spillway and Oil and Gas issues.

15.

Upon completion of the executive session at 11:48 a.m., the President reopened the meeting.

16.

With the recommendation of management and the Oil and Gas Committee, Director Stevens moved to approve an oil and gas lease to EOG Resources, Inc. for terms of \$8,380, 25% royalty, three (3) year primary term for the Water District's mineral interest in 4.19 net acres, more or less as shown on the plat below.



In addition, Ken Brummett is granted authority to execute the lease and all other documents necessary to complete this transaction. Director Leonard seconded the motion and the vote in favor was unanimous with Director Sparks abstaining for conflicts of interest.

17.

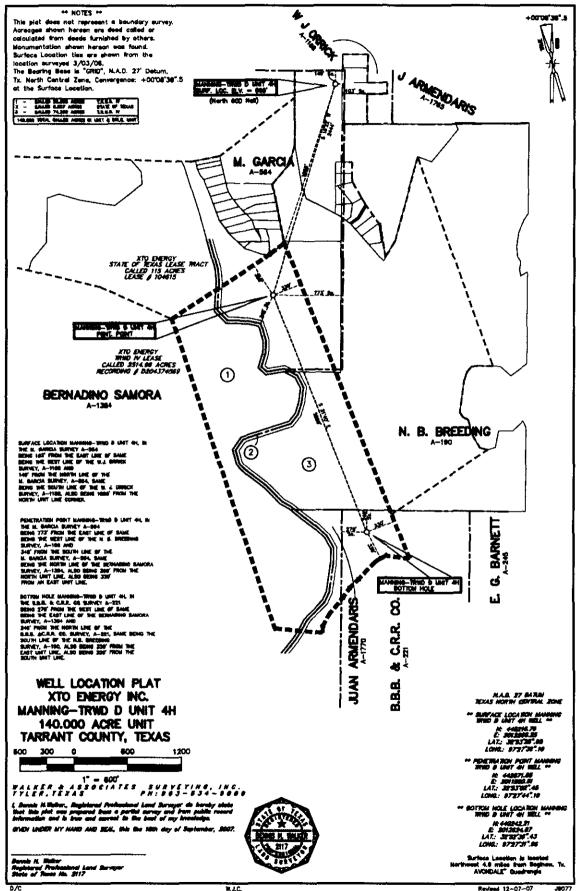
With the recommendation of management and the Oil and Gas Committee, Director Stevens moved to approve an oil and gas lease to Chesapeake Exploration L.L.C. for terms of \$554,587.50, 27.5% royalty, three (3) year primary term for the Water District's mineral interest in 44.367 acres as shown on the plat below.

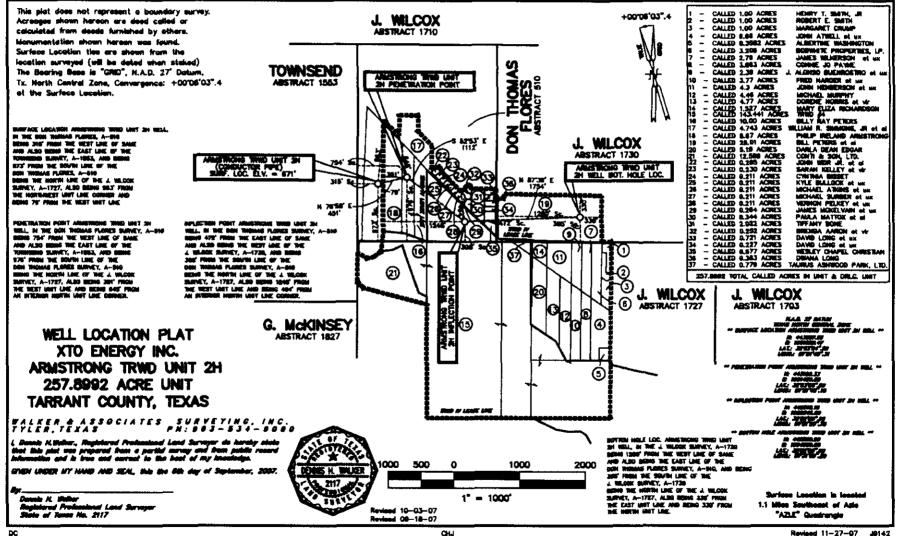


In addition, Ken Brummett is granted authority to execute the lease and all other documents necessary to complete this transaction. Director Sparks seconded the motion and the vote in favor was unanimous with Director Lane disclosing that his wife had a lease that was purchased by Chesapeake.

18.

With the recommendation of management and the Oil and Gas Committee, Director Sparks moved to ratify the pooling agreements executed by Ken Brummett on behalf of the Water District with XTO Energy, Inc. for the Manning TRWD D Unit #4H, and ratify the new adjusted acreage amounts which resulted from survey errors of the Armstrong TRWD #2H and Ellig #3H located at Eagle Mountain Lake as shown on Exhibits below.





This plat does not represent a boundary survey. +32 37 24 .9 Acresque shown hereon are deed colled or 1 ----23 4 5 --- 7 8 9 10 --CALLED 31.407 ACRES
CALLED 1.6 ACRES
CALLED 1.14 ACRES
CALLED 2.29 ACRES
CALLED 3.24 ACRES
CALLED 3.9 ACRES
CALLED 3.9 ACRES
CALLED 1.99 ACRES
CALLED 2.0 ACRES
CALLED 48.453 ACRES
CALLED 48.453 ACRES
CALLED 48.453 ACRES
CALLED 5.8 ACRES
CALLED 7.8 ACRES
CALLED 7.14 ACRES
CALLED 7.15 AC calculated from deeds furnished by others. Monumentation shown hereon was found. Surface Location ties are shown from the location surveyed 11/06 The Bearing Base is "GRIO", N.A.D. 27' Datum, Tx. North Central Zone, Convergence: +32'37'24".9 at the Surface Location. 97.16 TOTAL CALLED ACRES IN UNIT & DRLG. UNIT SURFACE LOCATION TELLS & UNET 2H WILL, IN 1967 4. WILDER SHIPLY, A-1721 185005 72H 19600 72H 196 PENETYANION POINT LEC. BLUE C UNIT 21 WELL, IN DR. 4 WARDER SHITTEY, A-1721 BROSS OF THE PENETY LEST OF SAME AND ALSO REPORT THE SHITTEY LEST OF THE B. SAMEON AND SHITTEY, A-124, AND SHITTEY LEST OF THE ALL THE SHITTEY, A-172, AND SHITTEY LEST OF THE ALL THE SHITTEY, A-172, BARE BROWNEY, A-172, BARE SHITTEY, A-174, ALSO SHITTEY, A-174, BARE SHITTEY, A-174, ALSO SHITTEY, ALSO SHITTEY, ALSO SHITTEY, ALSO SHITTEY, AND SHITTEY, ALSO SHITTEY, A JUAN ARMENDARIS BLIS C UNT SH WELL BOT, HOLE LOC PACE MET VANT LINE. DLAIR C MOST 201 MELL, NO THE S. SAMERA SERVICY, A-1204 SERVICE 2201 "PRODE THE SERVICY LINE OF SAME AND ALSO SERVICY SAME IN ANY THE A AND ALSO SERVICY, A-1204, AND SERVICE 1077" PRODE THE SAME LINE OF THE IN DANISHAS SERVICY, A-1204, SAME SERVICE SAME SERVICY, A-1204, SAME SERVICE SAME SERVICY, A-1204, SAME SERVICE SAME SERVICY, A-1204 AND SERVICE 2207 FROM THE MOST WAY LINE. 0 LISAP Z 2007 Z 0 <u>(a)</u> B. SAMORA WELL PENETRATION POINT · (0) J. WILCOX A-1721 S. HOPKINS C. KUYKENDALL WELL LOCATION PLAT ----- DRIVING DIRECTIONS -----AT THE INTERSECTION OF SEE AND FOSTER ROAD, GO NORTH ON FOSTER ROAD

1.6 MILES TO TEX MILE RINDOE ROAD, GO MEST ON TEN MILE INTOGE ROAD

2.1 MILES TO PAD ON RIGHT SIDE OF ROAD. XTO ENERGY INC. ELLIG C UNIT 3H 97.16 ACRE UNIT TARRANT COUNTY, TEXAS M.A.R. 27 M.R.M. TEUS MOPPI COUTHAL 2016 ** SUPFACE LOCATION BLIE & UNIT 3H 1821 ** 1000' 500' 1000' 2000 HE ASSETS SO E MONOREN LAT: SENIOT AS LONG: STREET, AS n 1" = 1000" M PENETRATION POINT BLUE C UNIT 3N HELL M WALKER & ASSOCIATES SURVEYING, INC. TYLER, TEXAS PN: 803-834-8000 # 436380.23 # 2010010.16 U.T. 325178*.22 LONG: 872618*.33 l, Dennie H.Walher., Registured Professional Land Surveyor de hereby stele that this plut use propored from a partial survey and from public record information and is true and correct to the best of my incubalge. -- BOTTON HOLE BLUG G WAT IN WELL --NE 438273.07 E SOIGOPEN LAT: STEETS ME LONG: 8738702.51 GIVEN UNDER MY HAND AND SEAL, this the 23-d day of January, 2007.

Donals M. Malker Registered Professional Land Surveyor State of Panes No. 2117

Surface Lecation in located 6.8 Miles West of SAGNAW "LAKE WORTH" Quadrangle Director Stevens seconded the motion and the vote in favor was unanimous with Director Lane disclosing he has a lease agreement with XTO.

19.

There being no further business before the Board of Directors, the meeting was adjourned.

President

Secretary